

Trek

Departure : Colombier le Vieux - Col de la Combe de Beaune

Arrival : Colombier le Vieux - Col de la Combe de Beaune

Markings : PR Ardèche

Cities : 1. Colombier-le-Vieux

1 - Col de la Combe de Beaune - 350 m Follow Saint Sorny 1.6 km Deyras 5.1 km

Go along the small road for 100m then turn left downhill onto a wide track. All the way down you have a beautiful view to the right overlooking the river Daronne Valley.

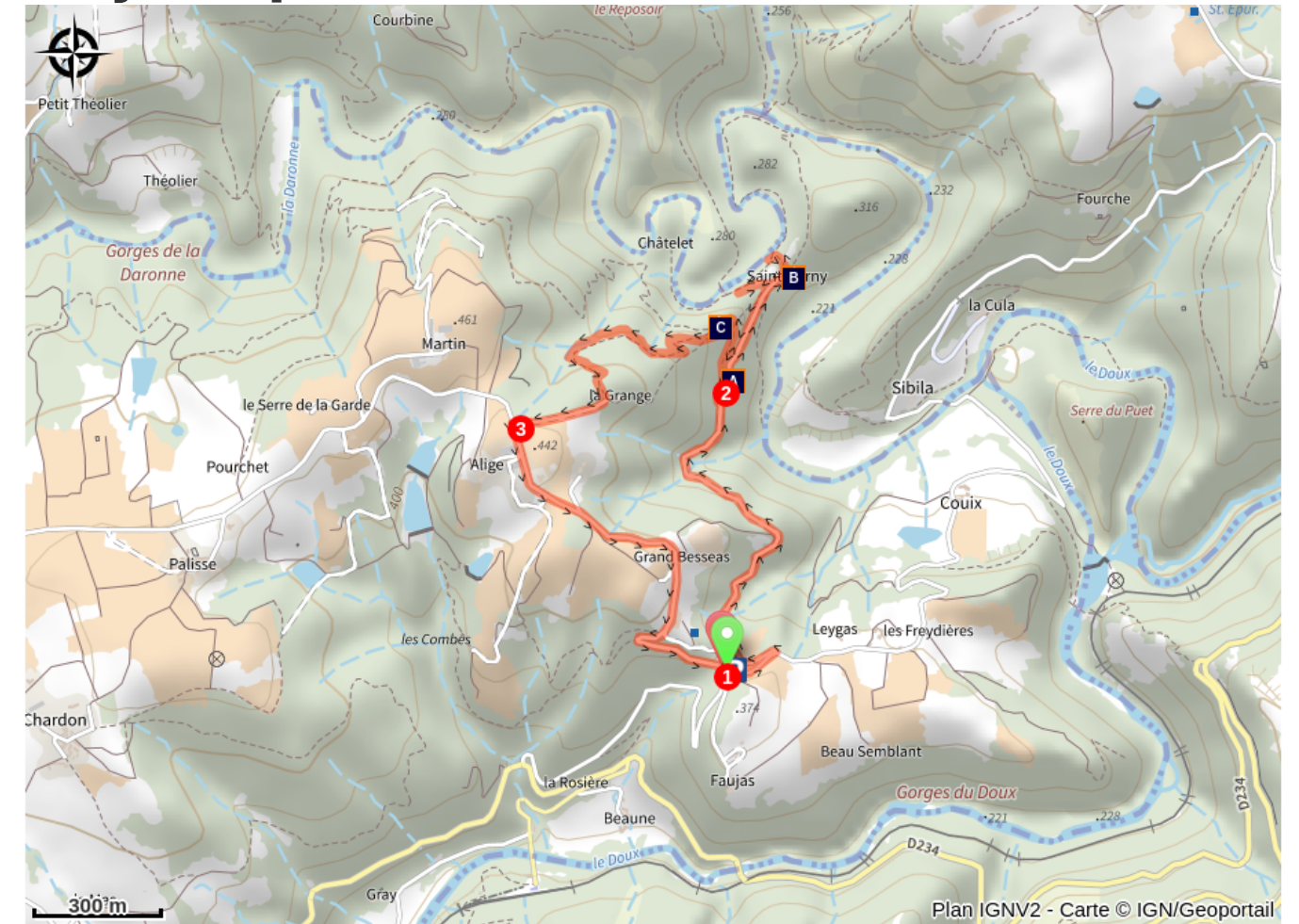
2 - Chemin de Chatelet - 280 m Follow Colombier le Vieux 4.3 km


The return journey takes you back on a lovely path through the forest with chestnut, Sylvester pine and oak trees. Occasionally an opening gives way to a view over the Daronne Gorges just below. Continue uphill until you reach the place called La Grange then carry on along the wide track.


3 - La Grange - 440 m Follow Saint Barthélémy le Plain 6.4 km


Follow the small lane to the left taking you back to the starting point.

On your path...



 The secret nature of the Daronne Gorges (A)

 The chapel of Sorny (B)

 Viewing point (C)

All useful information

How to come ?

Access

Follow the D234 from Saint Félicien as far as Colombier le Vieux. From the main central street towards Tournon turn left at the restaurant heading for La Freydière - Palisse. Go past the lane going down to the Daronne and straight on on the route de Clauzel. At the stone cross continue along the main road to the left then carry on ahead for 3km until you reach the car park and the rambling trail signpost situated at the road junction.

Advised parking

Col de la Combe de Beaune

Information desks

Office de tourisme Ardèche Hermitage
6, place du 8 mai 1945 - BP 70019, 26601 Tain
l'Hermitage

info@ah-tourisme.com
Tel : 04 75 06 06 12
<http://www.ardeche-hermitage.com>

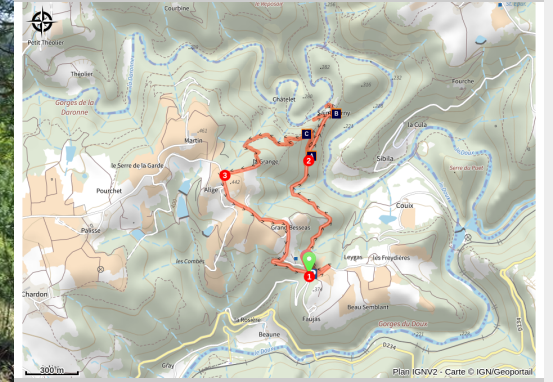


Saint Sorny

Ardèche Verte - Colombier-le-Vieux



Chapelle de Saint Sorny (Ardèche Hermitage Tourisme)



Enjoy this short, pleasant walk and discover the river Daronne valley with its meanders, gorges and nature trails. If you wish you can extend the ramble by going as far as the footbridge in Saint Sorny and back.

Useful information

Practice : Pédestre

Duration : 1 h 30

Length : 4.4 km

Trek ascent : 233 m

Difficulty : Easy

Type : Boucle

Themes : Fauna, Flora,
Freshness, Archéologie et
histoire